RESEARCH ARTICLE



Biogeography and conservation assessment of Bactrurus groundwater amphipods (Crangonyctidae) in the central and eastern United States

Steven J. Taylor¹, Matthew L. Niemiller¹

Illinois Natural History Survey, Prairie Research Institute, University of Illinois, 1816 S Oak St, Champaign IL 61820 USA

Corresponding author: Matthew L. Niemiller (cavemander17@gmail.com)

Academic editor: O. Moldovan Received 23 November 2015 Accepted 5 January 2016 Published 2 February 2016
http://zoobank.org/8262AEB6-79B3-418E-AFC4-5B137A112FB5

Citation: Taylor SJ, Niemiller ML (2016) Biogeography and conservation assessment of *Bactrurus* groundwater amphipods (Crangonyctidae) in the central and eastern United States. Subterranean Biology 17: 1–29. doi: 10.3897/ subtbiol.17.7298

Abstract

The subterranean amphipod genus *Bactrurus* (Amphipoda: Crangonyctidae) is comprised of eight species that occur in groundwater habitats in karst and glacial deposits of the central and eastern United States. We reexamine the distribution, biogeography, and conservation status of *Bactrurus* in light of new species distribution records and divergence time estimates in the genus from a recent molecular study. In particular, we discuss hypotheses regarding the distribution and dispersal of *B. mucronatus* and *B. brachycaudus* into previously glaciated regions of the Central Lowlands. We also conducted the first IUCN Red List conservation assessments and reassessed global NatureServe conservation ranks for each species. We identified 17 threats associated with increased extinction risk that vary in source, scope, and severity among species, with groundwater pollution being the most significant threat to all species. Our conservation assessments indicate that five of the eight species are at an elevated risk of extinction under IUCN Red List or NatureServe criteria, with one species (*B. cellulanus*) already extinct. However, none of the eight species are considered threatened or endangered by any state or federal agency. Significant knowledge gaps regarding the life history, ecology, and demography of each species exist. Given results of our conservation assessments and available information on threats to populations, we offer recommendations for conservation, management, and future research for each species.

Keywords

IUCN, Red List, NatureServe, glaciation, groundwater pollution, climate change, Teays River, Pleistocene

Copyright Steven J. Taylor, Matthew L. Niemiller. This is an open access article distributed under the terms of the Creative Commons Attribution License (CC BY 4.0), which permits unrestricted use, distribution, and reproduction in any medium, provided the original author and source are credited.

Introduction

The type species of the subterranean amphipod genus *Bactrurus* was originally described (as *Crangonyx mucronatus*) from specimens collected from a well in Normal, McClean County, Illinois, USA by Stephan A. Forbes (Forbes 1876). The description was published shortly before his appointment as the new director of the State Laboratory of Natural History, which would later become the Illinois Natural History Survey, with Forbes serving as its first director (Hays 1980; Mills 1958). Nearly 140 years later, we still have much to learn about *Bactrurus*, even beneath the very institution where study of this genus began. Over a century passed before a proper revision of this genus was completed (Koenemann and Holsinger 2001).

At present, Bactrurus comprises eight described species (Table 1) found in the eastern and central United States, in groundwater habitats including caves, springs, wells, and interstitial spaces in glacial sediments. Seven of the eight species are associated with groundwater habitats in karst terranes. Three species found in the Interior Low Plateau and Appalachian Valley are thought to be isolated, endemic relict species (the *B. wilsoni* group), while the other four species associated with karst terranes occur primarily in the Ozark Plateaus. In contrast, Bactrurus mucronatus (Forbes, 1876), which is the most widely distributed member of the genus, occurs almost exclusively in non-karst habitats in previously glaciated regions of the Central Lowlands. However, Bactrurus brachycaudus Hubricht & Mackin, 1940, a species largely associated with karst on either side of the Mississippi River Valley in Illinois and Missouri, also has been collected from previously glaciated regions of central Illinois where Koenemann and Holsinger (2001) reported specimens from drain tile outlets in glacial drift (Montgomery and Sangamon counties, Illinois). Unlike B. brachycaudus from most karst populations, specimens from central Illinois exhibit sexual dimorphism in the length of the telson, where males have about 20% longer telsons than females. Rather than a new species, Koenemann and Holsinger (2001) treated the Illinois populations as geographic variants of *B. brachycaudus*. Molecular analyses of the small-subunit rDNA gene also supported conspecific treatment (Englisch and Koenemann 2001).

In the course of ongoing studies of groundwater amphipods in North America, we collected specimens of *Bactrurus* from central Illinois, unexpectedly discovering specimens of *B. brachycaudus* significantly northeast of its known distribution in central Illinois. Here, we reexamine the distribution and biogeography of *Bactrurus* in light of the discovery of this new population, the recent description of a new species from the Ozark Plateaus of Arkansas (Holsinger et al. 2006), and the results of a recent divergence time analysis of amphipods that included three species of *Bactrurus* (Corrigan et al. 2014). In particular, we explore hypotheses regarding the distribution and dispersal of *B. mucronatus* and *B. brachycaudus* into previously glaciated regions of the Central Lowlands. Finally, we reviewed threats and conducted the first IUCN Red List conservation assessments for each of the eight species of *Bactrurus* and reassess the Nature-Serve global and state conservation ranks. No *Bactrurus* species have been subject to an IUCN Red List conservation status assessment, and NatureServe global conservation status species have not been reviewed in 9–14 years (since 2002–2007).

State T & E Status	SGCN [‡] (VA), Rare Animal List (TN)	absent ⁴ (IL), Species of Concern (MO)	absent ⁴ (IN)	absent ⁴ (KS), Species of Concern (MO), ODWC-II [#] (OK)	absent ⁴ (IA, II, IN, MI, OH)	SGCN [‡] (AR), Species of Concern (MO)
IUCN Red List Criteria	B1ab (i,ii, iii,iv)					
IUCN Red List Rank	CR	LC	EX	LC	LC	NT
Calculated NatureServe Rank	G	G4	GX	G3	G5	C3
Previous NatureServe Rank	G1	G4	GX	G4	G5	G2G3
Previously Assessed	2002	2002	2003	2002	2002	2004
Overall Threat Impact	High	41 Medium	Very High	Medium	Medium	80 14 Medium 2004 G2G3
Occurrences on Protected Land			0	3	00	14
⁽² md) OOA	12	408	4	52	596	80
EOO (km ²)	29	90,012	па	90,935 259,076		7,230
Occurrences	ŝ	114	-	15	153	20
States (Counties)	TN (1), VA (1)	IL (12), MO (19)	IN (1)	KS (8), MO (1), OK (2)	IA (3), IL (36), IN (26), MI (2), OH (11)	AR (2), MO (4)
Type Locality	TN: Claiborne Co.: Sour Kraut Cave (CB46)	MO: St. Louis Co.: Spring on Keifer Creek	IN: Monroe Co.: seep in basement of Jordan Hall, Indiana University, Bloomington	KS: Shawnee Co.: well at Topeka	IL: McClean Co.: well at Normal	AR: Randolph Co.: Mansell Cave
Соттоп Name	Cumberland Gap Cave Amphipod	Short-Tailed Groundwater Amphipod	Indiana Groundwater Amphipod [§]	Kansas Well Amphipod	Glacial Till Groundwater Amphipod [§]	Ozark Groundwater Amphipod [§]
Species	Bactrurus angulus Koenemann & Holsinger, 2001	Bactrurus brachycaudus Hubricht & Mackin, 1940	Bactrurus cellulanus Koenemann & Holsinger, 2001	Bactrurus hubrichti Shoemaker, 1945	Bactrurus mucronatus (Forbes, 1876)	Bactrurus pseudomucronatus Koenemann & Holsinger, 2001

Table 1. The described species of the genus Bactrurus (Amphipoda: Crangonyctidae), number of occurrences, type localities, general distribution, and conservation status.

3

State T & E Status	absent ^e (AR)	absent ^s (AL)		
IUCN Red List Criteria	D2	D2		
IUCN Red List Rank	Ŋ	NU		
Calculated NatureServe Rank	G	GI		
Previous NatureServe Rank	G1	2002 G1G2 G1 VU		
Previously Assessed	2007	2002		
Overall Threat Impact	High	High		
Occurrences on Protected Land	0	0		
(² mJ) OOA	~	4		
EOO (km ²)	na	na		
Occurrences	5			
States (Counties)	AR (2)	AL (1)		
Type Locality	AR: Sharp Co.: Cave City Cave	AL: Blount Co.: well in kitchen of residence		
Common Name	Cave City Groundwater Amphipod			
Species	Bactrurus speleopolis Holsinger, Sawicki & Graening, 2006	Bactrurus wilsoni Koenemann & Holsinger, 2001		

[‡] SGCN = Species of Greatest Conservation Need.

§ New common name – where prior common names have not been used or accepted, we propose common names to facilitate better communication for conservation

and management awareness.

[¶] absent = absent from state list.

ODWC-II = Oklahoma Department of Wildlife Conservation tier status II.

na = not enough occurrences to calculate a minimum convex hull.

Methods

Field surveys

Amphipods were collected from field drain tile outlets and caves by hand and using dip nets. Specimens were transported back to the laboratory alive for photography and subsequent preservation in 80 and 100% ethanol for morphological and future molecular analyses, respectively. Morphological identifications utilized the key and descriptions in Koenemann and Holsinger (2001), original descriptions of species (Forbes 1876; Hubricht and Mackin 1940), and comparisons with museum material.

Compiling distributional records

Distributional data for all *Bactrurus* species were compiled from literature sources and biological databases, including Hubricht and Mackin (1940), Hubricht (1943), Barnett (1970), Webb et al. (1998), Koenemann and Holsinger (2001), Reid et al. (2002), Sutton (2003), Holsinger et al. (2006), and Lewis (2015). Additional records from Indiana, collected by Julian Lewis, were obtained from the US National Museum (USNM) and from Lewis (unpublished data, 23 October 2015). Additional records from Illinois were obtained from the Illinois Natural History Survey Crustacean Collection (INHS-CC). Specimen identifications for INHS-CC material were confirmed by microscopic examination (SJT). Distributional data were georeferenced and mapped in ArcMap 10.1 (ESRI 2012) onto the United States karst map (Weary and Doctor 2014). Pleistocene glacial episodes in the central U.S. (Fullerton et al. 2003) also were overlain. Pre-Pleistocene river drainage patterns were adapted from various sources (Teller and Goldthwait 1991; Anderson 1988; Mayden 1988; Cupples and Van Arsdale 2014; Dutch 2015).

Conservation assessments

We conducted conservation assessments under both the IUCN Red List of Threatened Species (http://www.iucnredlist.org/) criteria and NatureServe conservation rank protocols (http://www.natureserve.org/). In addition to presenting IUCN Red List and NatureServe conservation status ranks, we present conservation status based on state agency listings.

IUCN Red List. Seven IUCN Red List categories are recognized on a continuum of increasing extinction risk (IUCN 2001): Least Concern (LC), Near Threatened (NT), Vulnerable (VU), Endangered (EN), Critically Endangered (CR), Extinct in the Wild (EW), and Extinct (EX). Two additional categories are also recognized: Data Deficient (DD) in which a species has been evaluated but insufficient data are available to make a determination on conservation rank, and Not Evaluated (NE) in which a

species has yet to be evaluated. The categories Critically Endangered, Endangered, and Vulnerable are considered 'Threatened' categories. A species may be classified under one of the 'Threatened' categories if it meets specific conditions under any one of five criteria (IUCN 2001): (A) past, present, or projected reduction in population size over three generations; (B) small geographic range in combination with fragmentation, population decline or fluctuations; (C) small population size in combination with decline or fluctuations; (D) very small population or very restricted distribution; or (E) a quantitative analysis of extinction risk. Criteria for threat classification under categories A, C, and E require evidence of declining trends in population size. IUCN Red List assessments followed definitions and guidelines outlined in IUCN (2010). We assessed the status of each species using IUCN Red List categories and criteria (IUCN 2001) using RAMAS Red List 3.0 (Akcakaya et al. 2007) to calculate risk categories.

NatureServe. NatureServe conservation status ranks are based on a one to five scale, from most to least at risk of extinction: G1 (Critically Imperiled), G2 (Imperiled), G3 (Vulnerable), G4 (Apparently Secure), and G5 (Secure). Two additional ranks associated with extinction exist: GH (Possibly Extinct) and GX (Presumed Extinct). Status ranks are assessed at three geographic scales: global (G), national (N), and state (S). We present ranks at the global and state scales. NatureServe ranks are based on ten primary factors grouped into three main categories: rarity, trends, and threats (Master et al. 2009). Rarity factors include range extent of occurrence (EOO), area of occupancy (AOO), number of occurrences, number of occurrences with good viability or ecological integrity, population size, and environmental specificity. Trend factors include both short-term and long-term trends in population size, EOO, AOO, number of occurrences, and viability or ecological integrity of occurrences. Threat factors include threat impact and intrinsic vulnerability to threats. Number of protected or managed occurrences and other factors can also be included to assess conservation status.

NatureServe global conservation status assessments for each lineage were calculated using default points and weights with the NatureServe Rank Calculator v3.186 (Faber-Langendoen et al. 2009; available at www.natureserve.org/conservation-tools/ conservation-rank-calculator). We assigned a value of "Very Narrow" for environmental specificity for *B. angulus, B. cellulanus, B. pseudomucronatus, B. speleopolis,* and *B. wilsoni,* as these species are primarily known from only a single habitat type. We assigned a value of "Narrow" for environmental specificity for *B. brachycaudus, B. hubrichti,* and *B. mucronatus.* These species are known from subterranean habitats but also springs and seeps.

Geographic range size. IUCN Red List and NatureServe conservation assessments use two different measures of geographic range size: EOO (also referred to as range extent) and AOO. We calculated EOO and AOO using the web-based program GeoCAT (Bachman et al. 2011; available at geocat.kew.org). EOO was calculated as a minimum convex hull. A grid size of 2 km (4 km²) was used to estimate AOO (Faber-Langendoen et al. 2009; IUCN 2010).

Abundance. Accurate estimates of population size and abundance and trends through time are rare for invertebrates in conservation assessments, as such data are particularly difficult to obtain for most species (Cardoso et al. 2011, 2012; Fox et al. 2011; Adriaens et al. 2015). Consequently, many IUCN assessments of invertebrates have used criteria B and D (Cardoso et al. 2012). Estimates of the reduction in AOO have been used as a surrogate for suspected reductions in population abundance under criterion A in some assessments (e.g., Adriaens et al. 2015), based on the assumption that abundance is correlated with the range of a species (Gaston 1994; Cardoso et al. 2011). However, this approach also has shortcomings (discussed in Cardoso et al. 2011). Abundance data are particularly difficult to obtain for subterranean taxa, because of the inaccessibility of and challenges associated with sampling subterranean habitats. Unsurprisingly, abundance data are limited for most populations of *Bactrurus*. However, historical and contemporary abundance data do exist for select populations, particularly those of range restricted species (i.e., *B. angulus, B. cellulanus*, and *B. wilsoni*). These data were included when applicable in NatureServe and IUCN Red List assessments.

Trends. The change in EOO, AOO, number of occurrences, and quality of habitat were determined over short- and long-term timescales when such data were available. Trends in abundance over time were largely not incorporated in assessments for reasons mentioned above. Long-term trends were considered from the year of first discovery of a species to the present day, while short-term trends were considered over the last 10 years.

Threats. We followed the threat assessment protocol outlined in Master et al. (2009) and the IUCN-Conservation Measures Partnership Classification of Threats (Salafsky et al. 2008) to evaluate the scope, severity and timing of observed, inferred, and suspected threats to each species. To assist in the identification of current and potential threats, we examined land cover and human population density surrounding occurrences for each species. Land cover data from the 2011 release of the National Land Cover Database (NLCD; Homer et al. 2015) were analyzed around a 2.5 km buffer (19.6 km² area) around each occurrence in ArcGIS v10.3. Because many of these cover types occur only in Alaska or coastal areas, we analyzed 15 major cover types that were collapsed into six broad categories: (1) developed land - open space, low-intensity, medium-intensity, and high-intensity urbanization; (2) forest - deciduous forest, evergreen forest, and mixed forest; (3) grassland/shrub - grassland with >80% total herbaceous vegetation and shrub/scrub; (4) pasture/hay planted for livestock grassing or the production of seed or hay crops; (5) cultivated crops, orchards, and vineyards; and (6) water, including open water and wetlands. We also examined human population density surrounding occurrences as a proxy for urbanization. Human population data were obtained for the 2010 U.S. Census from the U.S. Census Bureau (TIGER/Line® shapefiles available at https://www.census.gov/geo/maps-data/ data/tiger-data.html). We used the Intersect geoprocessing tool with the buffer shapefile generated previously and the polygon population and housing unit shapefile as input to create a shapefile used to calculate total population and population density within the buffer area around each occurrence. The Dissolve data management tool was used to summarize total population.

Protected and managed occurrences. Although the number of protected or managed occurrences is no longer considered in NatureServe conservation assessments, this information is of value for developing and prioritizing management decisions. We determined whether occurrences for each species occurred on state or federal protected areas (e.g., state parks, natural areas, national parks, state and national forests, etc.). Protected areas were obtained from the USGS Protected Areas Database (PAD-US) version 1.3 (shapefiles available at http://gapanalysis.usgs.gov/padus/).

Uncertainty. Uncertainty in values of assessment criteria is an important consideration when assessing conservation status, as uncertainty can strongly influence the assessment of extinction risk (Akcakaya et al. 2000; IUCN 2001; Gillespie et al. 2011). NatureServe accounts for uncertainty by allowing a range of ranks to show the degree of uncertainty in a conservation status when available information does not permit a single status rank (Master et al. 2009). The IUCN Red List assessment also deals with uncertainty by allowing a plausible range of values to be used to evaluate criteria (IUCN 2001, 2010; Mace et al. 2008). For both assessments, we adopted a moderate dispute tolerance considering the most likely plausible range of values for a criterion and excluding extreme or very unlikely values (Faber-Langendoen et al. 2009; IUCN 2010). RAMAS Red List allows the specification of user's attitude to risk and uncertainty by setting values for risk tolerance and dispute tolerance (Akcakaya et al. 2000). Risk tolerance ranges from 0 (extremely precautionary) to 1 (extremely evidentiary), while dispute tolerance ranges from 0 (inclusion of all estimates) to 1(inclusion of only the consensus estimates). For all assessments, we set risk tolerance to 0.5 (risk neutral) and dispute tolerance to 0.5.

Results

New distribution records

In 2011, David J. Soucek (Illinois Natural History Survey, University of Illinois), collected specimens identified as *B. brachycaudus* from the outlet of a field tile draining into the East Fork Embarras River in Champaign County, Illinois, USA (39.94505°N, 88.12310°W; 23 March 2011; Figs 1, 2, arrow A), and additional material of the same species was later collected from the same field tile outlet in 2015 (MLN & SJT; 28 May 2015). Also on 28 May 2015, we made a collection of *B. mucronatus* in the same county from a historical locality (large concrete drain pipe flowing into drainage ditch, 5.1 km N of Mayview in the Vermilion River Basin; 40.15754°N, 88.10506°W) as was collected by Koenemann and Englisch on 13 May 1999 and identified as *B. mucronatus* by Koenemann and Holsinger (2001). The East Fork Embarras River record (Figs 1, 2, arrow A) represents a 129 km northeastern range extension for *B. brachycaudus*. The distribution of *B. mucronatus* is extended to the southwest in Indiana on the basis of USNM records, and northwards in Illinois to Cook and Lee counties based on INHS-CC records. Finally,

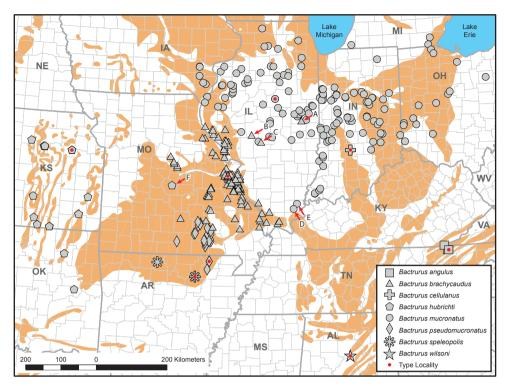


Figure 1. Distribution of species of the genus *Bactrurus* (Amphipoda, Crangonyctidae) in relation to karst. Karst areas are based on Weary and Doctor (2014). Letters **A–F** (red arrows) are localities discussed in the body of the text.

we (MLN, SJT, D. Soares, and T. Haspel-Soares) collected a single adult *B. hubrichti* on 13 July 2015 from Klug's Cave, Miller Co., Missouri.

Distribution and biogeography

Almost all *Bactrurus* species are associated with karst terranes (Fig. 1), with the majority of species restricted to a single karst region. Three species, *B. angulus*, *B. cellulanus*, and *B. wilsoni*, have extremely restricted distributions and are endemic to isolated karst areas in the Interior Low Plateau and Appalachian Ridge and Valley. *Bactrurus speleopolis* also has a limited distribution but is parapatric to *B. pseudomucronatus* in the Ozark Highlands. Among the broadly distributed species, *B. hubrichti* is associated with the Flint Hills karst in Kansas and Oklahoma (with one notable exception in Missouri: Figs 1, 2, arrow F). *Bactrurus brachycaudus* is associated with springs and caves along either side of the Mississippi River. However, three localities in central Illinois (Figs 1, 2, arrows A, B, and C) are disjunct from the main distribution in areas strongly impacted by Pleistocene glacial drift, including the new locality reported above.

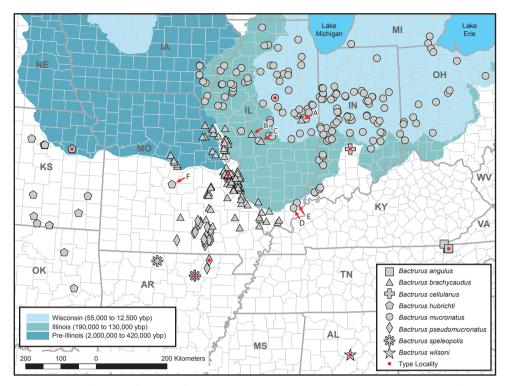


Figure 2. Distribution of species of the genus *Bactrurus* (Amphipoda, Crangonyctidae), overlain on a map of the maximum extent of Pleistocene glacial episodes derived from Fullerton et al. (2003). Letters **A–F** (red arrows) are localities discussed in the body of the text.

Occurrences, EOO, and AOO

We compiled 309 occurrence records from several literature sources, state and personal biological databases, and museum collections for the eight described *Bactrurus* species. The vast majority (86.4%) of these records are associated with two species (Table 1): *B. brachycaudus* and *B. mucronatus*. Two species, *B. cellulanus* and *B. wilsoni*, are known from only a single locality, and two others, *B. angulus* and *B. speleopolis*, are known from three and two localities, respectively. EOO was quite variable among species (Table 1), ranging from 29 km² to 259,076 km² with a mean of 89,456 \pm 104,321 km². EOO could not be calculated for three species known from two or fewer occurrences: *B. cellulanus*, *B. speleopolis*, and *B. wilsoni*. AOO averaged 146 \pm 227 km², with a minimum of 4 km² and a maximum of 596 km².

Abundance

Less than 15 individuals in total have been observed or collected for three species. A total of four specimens of *B. cellulanus* have been collected on three occasions in

1962–1963 from a groundwater seep-stream in the subbasement of Jordan Hall on the campus of Indiana University in Bloomington, Indiana (Koenemann and Holsinger 2001). *Bactrurus wilsoni* is known from only one site and six specimens: four specimens were collected from a residential well in Blount Co., Alabama, on three occasions in 1982–1983. However, a single specimen was collected on two separate occasions in June 1999 (Koenemann and Holsinger 2001). The type locality of *B. wilsoni* has not been visited since 1999 to our knowledge. Seven specimens of *B. angulus* were collected from three localities in Claiborne Co., Tennessee, and Lee Co., Virginia, in the 1970s. Repeat visits to these caves in 1996–1997 did not yield any additional observations or specimens (Koenemann and Holsinger 2001). However, six individuals were observed at one locality in Tennessee in June 2015, confirming the continued presence of this species (MLN, unpublished data). Up to 25 individuals have been observed at the type locality of *B. speleopolis* in Sharp Co., Arkansas during surveys in 2001–2004 (Graening et al. 2005; Holsinger et al. 2006).

The other four *Bactrurus* species are comparatively more abundant. Although fewer than 10 individuals have been reported during surveys for the majority of occurrences, all four species can be locally abundant. For example, over 30 individuals have been observed during single surveys at one locality of *B. hubrichti*, two localities of *B. pseudomucronatus*, five localities of *B. brachycaudus*, and 13 localities of *B. mucronatus*. Over 1,000 individuals of *B. hubrichti* were reported over a 20-month period in 1990–1992 during a study of a spring at the Konza Prairie Research Natural Area in Riley Co., Kansas (Edler and Dodds 1996).

Trends

EOO and AOO for each *Bactrurus* species, with the exception of *B. cellulanus* and *B. angulus*, likely have not decreased significantly in the last 10 or even 50 years. *Bactrurus cellulanus* has not been seen since 1963, as termiticide applications to the grounds around the type locality extirpated all aquatic subterranean life, including *B. cellulanus* (Lewis 2012, 2015). *Bactrurus angulus* has not been observed from two of the three known occurrences since the 1970s: the type locality in Tennessee since 1977 and from the locality in Virginia since 1979. EOO and AOO have increased for *B. brachycaudus* and *B. mucronatus* in recent years due to increased study and inventory efforts in Il-linois and Indiana.

Threats

Dominant land use surrounding occurrences of each species varied widely among species (Fig. 3). Developed (urban) areas was the prevalent land use surrounding occurrences of *B. cellulanus* (86.8% of the area), which occurred in Bloomington, Indiana, but the percentage of developed land was not greater than 15% for any other species.

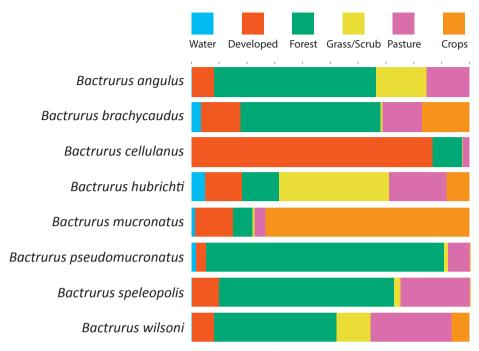


Figure 3. Land use within the ranges of the eight species of the genus *Bactrurus*. Based on the National Land Cover Database (Homer et al. 2015), collapsed into six categories (see Methods).

Cropland was the most prevalent land use surrounding occurrences of *B. mucronatus* (73.2%) but was only greater than 10% in one other species (*B. brachycaudus*). Pasture was common (>20%) surrounding occurrences of three species: *B. hubrichti*, *B. speleopolis*, and *B. wilsoni*. Forest was the prevalent land use surrounding occurrences of five species: *B. pseudomucronatus* (85.6%), *B. speleopolis* (62.7%), *B. angulus* (58.3%), *B. brachycaudus* (50.2%), and *B. wilsoni* (44.0%). Grassland-scrub was the prevalent land use surrounding occurrences of *B. hubrichti* (39.8%).

We identified 17 threats that either have been documented or may affect populations of *Bactrurus* at present or in the near future (Table 2). These threats vary in impact among *Bactrurus* species and likely among regions within the widely distributed species, such as *B. mucronatus*. Groundwater pollution is the primary threat that has the greatest probability of impacting local populations of *Bactrurus* species. However, the potential sources of groundwater pollution vary among species depending on land use within the recharge areas of documented occurrences. For example, contamination associated with agriculture, such as pesticides, herbicides, and livestock waste, are more likely to impact populations of *B. mucronatus*, where cropland is the prevailing land use surrounding occurrences. Application of insecticides, herbicides, and fungicides onto lawns, gardens, and landscaping is a threat to populations in urban residential areas. Repeated termiticide application is believed to be the primary cause of extinction of *B. cellulanus* (Lewis 2012, 2015). *Bactrurus* populations in urban and rural residen-

Threatst <th></th> <th colspan="3"></th> <th></th> <th></th> <th colspan="3">-</th>							-		
1.1. Housing & urban areasLLLHLLLLLL1.2. Commercial & industrial areasNLMLLNLNLN2. Agriculture & aquacultureLMLMLL	Threat	B. angulus	B. bracbycaudus	B. cellulanus	B. hubrichti	B. mucronatus	B. pseudomucronatus	B. speleopolis	B. wilsoni
1.1. Housing & urban areasLLLHLLLLLL1.2. Commercial & industrial areasNLMLLNLNL2. Agriculture & aquacultureLMLMLLL	1. Residential & commercial development	L	М	Н	L	L	L	L	L
1.2. Commercial & industrial areasNLMLLNLN2. Agriculture & aquacultureLMLMMLLLL2.1. Annual & perennial non-timber cropsNLNLHNNL2.3. Livestock farming & ranchingLLLLLLLLLL3. Energy production & miningNLNNNNNN3.1. Oil & gas drillingNLNNNNNN3.2. Mining & quaryingNLNNNNNN4. Transportation & service corridorsLLHLLLLL5. Biological resource useLLLLLLLLLL6.1. Recreational activitiesLLNLLLLLLL7. Natural system modificationsLLNLLLLLLL9. PollutionLLVHLMLLLLLL9.1. Domestic & urban waste waterLLNNNNNN9.3. Agricultural & forestry effluentsNLNNNNNN9.4. Garbage & solid wasteNLNNNNNNN <t< td=""><td>*</td><td>L</td><td>L</td><td>Н</td><td>L</td><td>L</td><td>L</td><td>L</td><td>L</td></t<>	*	L	L	Н	L	L	L	L	L
2.1. Annual & perennial non-timber cropsNLNLHNN2.3. Livestock farming & ranchingLL		N	L	М	L	L	N	L	N
2.3. Livestock farming & ranchingLLL <t< td=""><td>2. Agriculture & aquaculture</td><td>L</td><td>М</td><td>L</td><td>М</td><td>М</td><td>L</td><td>L</td><td>L</td></t<>	2. Agriculture & aquaculture	L	М	L	М	М	L	L	L
3. Energy production & miningNLNNNNN3.1. Oil & gas drillingNLNNNNNN3.2. Mining & quarryingNLNNLNNNN3.2. Mining & quarryingNLNNLNNNN4. Transportation & service corridorsLLHLLLLLL4. Transportation & service corridorsLLHLLLLLL5. Biological resource useLLLLLLLLLL5.1. Hunting & collecting animalsLLLLLLLLLL6.1. Recreational activitiesLLNLLLLLLL7. Natural system modificationsLLNLLLLLL9. PollutionLLNLLLLLLL9.1. Domestic & urban waste waterLLNLNNNNN9.3. Agricultural & forestry effluentsNLNLNNNNNN9.4. Garbage & solid wasteNLNNNNNNNNNNNNNNNNNN <t< td=""><td>2.1. Annual & perennial non-timber crops</td><td>N</td><td>L</td><td>N</td><td>L</td><td>Н</td><td>N</td><td>Ν</td><td>L</td></t<>	2.1. Annual & perennial non-timber crops	N	L	N	L	Н	N	Ν	L
3.1. Oil & gas drillingNLNNNNNN3.2. Mining & quarryingNLNNLNNNN4. Transportation & service corridorsLLHLLLLLL4. Transportation & service corridorsLLHLLLLLL4. Transportation & service corridorsLLHLLLLLL4. Transportation & service corridorsLLHLLLLLL5. Biological resource useLLLLLLLLLLL5.1. Hunting & collecting animalsLLL<		L	L	L	L	L	L	L	L
3.2. Mining & quarryingNLNNLNNN4. Transportation & service corridorsLLHLLLLLL4. Transportation & service corridorsLLHLLLLLL4. Transportation & service corridorsLLHLLLLLL5. Biological resource useLLLLLLLLLL5.1. Hunting & collecting animalsLLLLLLLLLL6.1. Recreational activitiesLLLNLLLNN7. Natural system modificationsLLNLLLLLL9. PollutionLLLNLLLLLL9.1. Domestic & urban waste waterLLNLLLLLL9.3. Agricultural & forestry effluentsNLNNNNNN9.4. Garbage & solid wasteNLNNNNNMM11. Climate change & severe weatherMLMLLMMM11.2. DroughtsLLLLLLLLLLL	3. Energy production & mining	N	L	N	Ν	Ν	N	Ν	N
4. Transportation & service corridorsLLLHLLLL4. Transportation & service corridorsLLLHLLLLL4. Transportation & service corridorsLLLHLLLLLL4. Transportation & service corridorsLLLHLLLLLLL5. Biological resource useLLLLLLLLLLLL5.1. Hunting & collecting animalsLLLLLLLLLLLL6.1. Recreational activitiesLLNLLLLLNNN7. Natural system modificationsLLNLLLLLLLLL7. Natural system modificationsLLNLLLLLLLL9. PollutionLLNLNLLLLLLL9.1. Domestic & urban waste waterLLVHLMLLLLLL9.2. Industrial & military effluentsNLMLNNNNNN9.3. Agricultural & forestry effluentsLLNNNNNNNN <t< td=""><td>3.1. Oil & gas drilling</td><td>N</td><td>L</td><td>N</td><td>Ν</td><td>Ν</td><td>N</td><td>Ν</td><td>N</td></t<>	3.1. Oil & gas drilling	N	L	N	Ν	Ν	N	Ν	N
4.1. Roads & railroadsLLLHLLLLLL5. Biological resource useLLLLLLLLLL5.1. Hunting & collecting animalsLLLLLLLLLLL6. Human intrusions & disturbanceLLNLLLLNLLN6.1. Recreational activitiesLLNLLLLNLLLN7. Natural system modificationsLLNLLLLLLLL7.1. Dams & water management/useLLNLLLLLLLL9. PollutionLLVHLMLLLLLLL9.1. Domestic & urban waste waterLLWHLMLLLLLL9.3. Agricultural & forestry effluentsNLNN <td< td=""><td>3.2. Mining & quarrying</td><td>Ν</td><td>L</td><td>N</td><td>Ν</td><td>L</td><td>N</td><td>Ν</td><td>N</td></td<>	3.2. Mining & quarrying	Ν	L	N	Ν	L	N	Ν	N
5. Biological resource useLLL <thl< th="">LL</thl<>	4. Transportation & service corridors	L	L	Н	L	L	L	L	L
5.1. Hunting & collecting animalsLLLLLLLLL6. Human intrusions & disturbanceLLLNLLLLLN6.1. Recreational activitiesLLLNLLLLLN7. Natural system modificationsLLLNLLLLLL7.1. Dams & water management/useLLNLLLLLL9. PollutionLLLVHLMLLLL9.1. Domestic & urban waste waterLLVHLMLLL9.2. Industrial & military effluentsNLMLNNNN9.3. Agricultural & forestry effluentsLLNNNNNN9.4. Garbage & solid wasteNLNNNNNMM11. Climate change & severe weatherMLMLLMMM11.2. DroughtsLLLLLLLLLLLL	4.1. Roads & railroads	L	L	Н	L	L	L	L	L
6. Human intrusions & disturbanceLLNLLLLN6.1. Recreational activitiesLLNLLLLN7. Natural system modificationsLLNLLLLLL7. Natural system modificationsLLNLLLLLL7.1. Dams & water management/useLLNLLLLLL9. PollutionLLLVHLMLLLL9.1. Domestic & urban waste waterLLVHLMLLL9.2. Industrial & military effluentsNLMLNNNN9.3. Agricultural & forestry effluentsLLNNNNNN9.4. Garbage & solid wasteNLNNNNNMM11. Climate change & severe weatherMLMLLMMM11.2. DroughtsLLLLLLLLLLLL	5. Biological resource use	L	L	L	L	L	L	L	L
6.1. Recreational activitiesLLNLLLLN7. Natural system modificationsLLNLLLLLLL7.1. Dams & water management/useLLNLLLLLLL9. PollutionLLLVHLMLLLL9.1. Domestic & urban waste waterLLVHLMLLL9.2. Industrial & military effluentsNLMLNNNN9.3. Agricultural & forestry effluentsLLNLMLLL9.4. Garbage & solid wasteNLNNNNNM11. Climate change & severe weatherMLMLLMMM11.2. DroughtsLLLLLLLLLLL	5.1. Hunting & collecting animals	L	L	L	L	L	L	L	L
7. Natural system modificationsLLNLLLLL7. Natural system modificationsLLNLLLLLL7.1. Dams & water management/useLLNLLLLLLL9. PollutionLLLVHLMLLLL9. PollutionLLLVHLMLLL9.1. Domestic & urban waste waterLLVHLLLLL9.2. Industrial & military effluentsNLMLNNNN9.3. Agricultural & forestry effluentsLLNLMLLLL9.4. Garbage & solid wasteNLNNNNLN11. Climate change & severe weatherMLMLLMMM11.1. Habitat shifting & alterationMLMLLLLLLL12. DroughtsLLLLLLLLLLLL	6. Human intrusions & disturbance	L	L	N	L	L	L	L	N
7.1. Dams & water management/useLLNLLLLLL9. PollutionLLVHLMLLL9. PollutionLLVHLMLLL9.1. Domestic & urban waste waterLLVHLLLLL9.2. Industrial & military effluentsNLMLNNNN9.3. Agricultural & forestry effluentsLLNLMLLL9.4. Garbage & solid wasteNLNNNNLN11. Climate change & severe weatherMLMLLMMM11.1. Habitat shifting & alterationMLLLLLLLLL12. DroughtsLLLLLLLLLLL	6.1. Recreational activities	L	L	N	L	L	L	L	N
9. PollutionLLVHLMLLL9.1. Domestic & urban waste waterLLVHLLLLL9.2. Industrial & military effluentsNLMLNNNN9.3. Agricultural & forestry effluentsLLNLMLLLL9.4. Garbage & solid wasteNLNNNNLN11. Climate change & severe weatherMLMLLMMM11.1. Habitat shifting & alterationMLLLLLLLL11.2. DroughtsLLLLLLLLLLL	7. Natural system modifications	L	L	N	L	L	L	L	L
9.1. Domestic & urban waste waterLLVHLLLLLL9.2. Industrial & military effluentsNLMLNNNN9.3. Agricultural & forestry effluentsLLNLMLLLL9.4. Garbage & solid wasteNLNNNNLN11. Climate change & severe weatherMLMLLMMM11.1. Habitat shifting & alterationMLMLLMMM11.2. DroughtsLLLLLLLLLL	7.1. Dams & water management/use	L	L	N	L	L	L	L	L
9.2. Industrial & military effluentsNLMLNNN9.3. Agricultural & forestry effluentsLLNLMLLL9.4. Garbage & solid wasteNLNNNNLN11. Climate change & severe weatherMLMLLMMM11.1. Habitat shifting & alterationMLMLLMMM11.2. DroughtsLLLLLLLLLL	9. Pollution	L	L	VH	L	М	L	L	L
9.3. Agricultural & forestry effluentsLLNLMLLL9.4. Garbage & solid wasteNLNNNNLN11. Climate change & severe weatherMLMLLMMM11.1. Habitat shifting & alterationMLMLLMMM11.2. DroughtsLLLLLLLLLL	9.1. Domestic & urban waste water	L	L	VH	L	L	L	L	L
9.4. Garbage & solid wasteNLNNNLN11. Climate change & severe weatherMLMLLMMM11.1. Habitat shifting & alterationMLMLLMMM11.2. DroughtsLLLLLLLLLL	9.2. Industrial & military effluents	Ν	L	М	L	Ν	N	Ν	N
11. Climate change & severe weatherMLMLMMM11.1. Habitat shifting & alterationMLMLLMMM11.2. DroughtsLLLLLLLLLL	9.3. Agricultural & forestry effluents	L	L	N	L	М	L	L	L
11.1. Habitat shifting & alterationMLMLMMM11.2. DroughtsLLLLLLLLLL	9.4. Garbage & solid waste	Ν	L	N	Ν	N	N	L	N
11.2. Droughts L L L L L L L L L	· · · · ·	М		М				М	М
	11.1. Habitat shifting & alteration	М	L	M	L	L	M	М	М
11.4. Storms & flooding N	0								
	11.4. Storms & flooding	N	N	N	Ν	N	N	N	N

Table 2. List of possible threats facing each species of *Bactrurus* following the classification proposed by Salafsky et al. (2008). Threat impacts are negligible (N), low (L), medium (M), high (H), and very high (VH).

tial areas are also susceptible to exposure to leachate from septic tanks and sewers. A growing threat is the increase in conversion of land into impervious surfaces, such as roads, parking lots, and sidewalks, associated with urbanization, particularly for populations of *Bactrurus* near growing metropolitan areas.

Any change in land use from natural to disturbed states has the potential to impact populations of *Bactrurus* through habitat degradation associated with changes in sediment and nutrient loads, hydrological regimes, and thermal profiles. Other potential threats include mining operations, climate change, over-collection associated the scientific studies, and disturbance of cave populations associated with human visitation for research, recreational, or commercial purposes. At the present time, no evidence exists for a documented decline as a result of these additional threats. The known exception is one population of *B. brachycaudus* was extirpated when a cave system was destroyed by mining in Ste. Genevieve Co., Missouri.

Occurrences on protected areas

The majority of *Bactrurus* occurrences are located on private land (78.3%). However, the percentage of protected occurrences (those that occur on state or federal protected land) is highly variable among species. No occurrences of *B. cellulanus*, *B. speleopolis*, and *B. wilsoni* occur on protected lands. In contrast, 70.0% of occurrences of *B. pseudomucronatus* occur on protected land, with most occurring on land units of Mark Twain National Forest or conservation areas owned by the Missouri Department of Conservation. Just 5.2% occurrences of *B. mucronatus* occur on protected land, despite 153 occurrences in total. Between 20.0 and 36.0% of occurrences occur on protected land for the remaining three species (*B. angulus*, *B. brachycaudus*, and *B. hubrichti*).

Conservation status

IUCN Red List. None of the eight species of *Bactrurus* had been assessed previously under IUCN Red List criteria (IUCN 2015). Applying IUCN criteria and their associated subcriteria to *Bactrurus* species resulted in three species being classified as threatened (Table 1): *B. angulus* as Critically Endangered under criterion B1ab(i.ii,iii,ii), *B. speleopolis* as Vulnerable under criterion D2, and *B. wilsoni* as Vulnerable under criterion D2. *Bactrurus cellulanus* was classified as "Extinct." *Bactrurus pseudomucronatus* was classified as "Near Threatened," as there is no current evidence for a decline in EOO, AOO, or quality of habitat. However, only 20 occurrences are known, and any significant threat could result in the species soon qualifying for "Vulnerable" under criterion B1 or B2. The remaining three species (*B. brachycaudus, B. hubrichti*, and *B. mucronatus*) were classified as "Least Concern."

NatureServe. *Bactrurus cellulanus* is "Presumed Extinct" (GX), as this species has not been observed since the 1960s, and additional populations have not been discovered despite intensive surveys of cave and spring communities in karst of southern Indiana. Five of the eight species are considered threatened under NatureServe criteria (Table 1) with a ranking of "Vulnerable" or higher (G1–G3). Bactrurus angulus, B. wilsoni, and *B. speleopolis* are at the highest risk of extinction, with a ranking of "Critically Imperiled" (G1). These three species are known from three or fewer occurrences and have extremely restricted distributions. *Bactrurus pseudomucronatus* and *B. hubrichti* were assessed as "Vulnerable" (G3). Only *B. brachycaudus* (G4) and *B. mucronatus* (G5) are not considered at risk of extinction.

Discussion

Biogeography

Of the eight described *Bactrurus*, only *B. brachycaudus* and *B. mucronatus* are not entirely associated with karst, although the majority of *B. brachycaudus* localities are known from karst terranes. Only *B. mucronatus* fails by any measure to demonstrate an association with karst terrane, with specimens found broadly across the Midwestern United States from southeastern Iowa to central Ohio and southern Michigan (Fig. 1). Koenemann and Holsinger (2001) discussed the biogeographic distribution of *Bactrurus*, noting a concentration of diversity in the Central Lowland and Ozark Plateaus. Only *B. mucronatus* occurs almost exclusively to the north of the maximum extent of glacial ice during the Pleistocene, which is in contrast to spatial patterns of subterranean biodiversity in temperate North America where the vast majority of subterranean biodiversity occurs exclusively south of this line (Culver et al. 2003).

It is often assumed that subterranean habitats were either destroyed or too inhospitable for most subterranean fauna to survive beneath glacial ice sheets during the Pleistocene (Vandel 1965; Peck and Christiansen 1990; Culver and Pipan 2009). Both geological and climatic processes during this epoch have influenced the distributions of temperate subterranean fauna in North America (Barr 1968; Holsinger 2000; Culver and Pipan 2009; Niemiller et al. 2013b). Two primary hypotheses have been proposed to explain the distribution of B. mucronatus and other subterranean species that occur north of the line of maximal extent of Pleistocene glacial ice. One possibility is that groundwater amphipods, including *Bactrurus*, were able to survive in groundwater refugia beneath the ice (Holsinger 1978, 1981, 1986). Alternatively, amphipods dispersed northward colonizing groundwater in the glacial deposits left behind by the receding glaciers (Holsinger 1978; Lewis and Bowman 1981). Because the closest relative of B. mucronatus (B. pseudomucronatus) occurs further south in the unglaciated Ozark Plateaus, Holsinger (1986) considered the present-day distribution of B. mucronatus more likely reflected the latter scenario. Bactrurus mucronatus is the only species in the genus not generally restricted to karst, and it is instead adapted to life in saturated soils and underlying layers (Koenemann and Holsinger 2001). Because it is not restricted to karst, B. mucronatus was uniquely (unlike most of its congeners) suited to recolonize interstices of loosely consolidated, saturated drift and underlying strata as glaciers retreated, moving into areas formerly covered by the Wisconsin glacial ice sheet only after its retreat. Under this scenario, B. mucronatus populations in western and southern Illinois would represent much older populations, established at least 130,000 to 55,000 years ago (i.e., prior to the Illinoisian and Wisconsinan glacial episodes) and possibly much older (e.g., Miocene, 23.03 to 5.33 mya), while those in central Illinois and areas north and east would represent much younger populations derived from these older, southwestern populations. Under this scenario, the youngest populations of B. mucronatus would occur in northern Indiana, northern Ohio, and southern Michigan.

However, Koenemann and Holsinger (2001) suggested post-glacial range expansion may be less likely given the relatively short post-glacial time available for dispersal from the Ozark Plateaus or southwestern Illinois (19,000-10,000 ybp) and the presumed poor dispersal ability of B. mucronatus. Koenemann and Holsinger (2001) further argued against a post-glacial range expansion hypothesis by noting that the range of *B. brachycaudus* bisects the collective distributions of *B. mucronatus* and *B.* pseudomucronatus. Bactrurus mucronatus and B. pseudomucronatus are sister species (Koenemann and Holsinger 2001; Corrigan et al. 2014), with the latter occurring in karst terranes of the Ozark Plateaus. Koenemann and Holsinger (2001) hypothesized that B. mucronatus originated south of the maximum extent of Pleistocene glaciation, perhaps in southern Illinois and Missouri. As the glaciers receded, divergence of B. mucronatus and B. pseudomucronatus occurred. In this scenario, relict populations of B. mucronatus would be expected to occur between the gap between the distributions of each species that is now occupied by B. brachycaudus. Koenemann and Holsinger (2001) hypothesized further that a geographic distributional pattern associated with major post-glacial drainage basins would be expected in B. mucronatus under a postglacial expansion hypothesis; however, such a pattern is notably absent. Koenemann and Holsinger (2001) also suggested that the occurrence of *B. brachycaudus* at several localities north of the maximum extent of glaciation "appear to be exceptional occurrences," indicating possible barriers to dispersal in glacial sediments in western Illinois. However, our new record 129 km northeast suggests that barriers to dispersal may not be as strong as suggested by Koenemann and Holsinger (2001).

Instead, Koenemann and Holsinger (2001) favored a subglacial refugia hypothesis whereby *B. mucronatus* survived *in situ* under episodic glaciation of the Wisconsin (55,000 to 12,500 ybp) and Illinois (190,000 to 130,000 ybp), moving vertically rather than horizontally into sand and gravel layers deposited by glaciers. While Koenemann and Holsinger (2001) stated that permafrost did not penetrate the ground deeper than 5 meters, allowing persistence of *B. mucronatus* in aqueous media below this level, it is possible that the Pleistocene glaciers were largely free of an underlying permafrost layer because the weight of the glaciers lowers the melting point of water, and temperate glaciers typically have subglacial flowing waters (Sharp 1988). Moreover, there is growing evidence that groundwater amphipods have persisted beneath glacial ice. At least six species of amphipods are thought to have persisted in subglacial refugia. Stygobromus canadensis occurs in a section of Castlegaurd Cave overlain by Mount Castleguard glaciers and the Columbian Icefields in Alberta, Canada (Holsinger 1980, 1981; Holsinger et al. 1983). Three other stygobromids occur in previously glaciated regions and are hypothesized to have persisted in subglacial refugia during the Pleistocene: S. iowae (Peck and Christiansen 1990), S. putealis (Peck and Christiansen 1990), and S. tenuis tenuis (Smith 1985). A species and family of Crangonyctoidea (family Crymostygidae), Crymostygius thingvallensis Kristjánsson & Svavarsson, 2004 from Iceland, and another crangonyctid, Crangonyx islandicus Svavarsson & Kristjánsson, 2006, also from Iceland, are thought to have persisted in subglacial refugia since the Pliocene when glaciers covered Iceland, from 2.6 mya until about 10,000-12,000 ybp (Kristjánsson

and Svavarsson 2004, 2007; Svavarsson and Kristjánsson 2006; Kornobis et al. 2010, 2011). Groundwater amphipods in the genus *Niphargus* (family Niphargidae) likely persisted beneath glaciers during the Pleistocene in northern Europe (McInerney et al. 2014). Finally, experiments by Espinasa et al. (2015) demonstrate that the crangonyc-tid *Stygobromus allegheniensis* Holsinger, 1967 in the eastern United States can survive being frozen in ice, at least for a short duration.

A recent molecular study by Corrigan et al. (2014) sheds further light on the biogeography of *Bactrurus*. This study reconstructed the time-calibrated phylogeny of deep sea amphipods in North America using five loci but also included three species of *Bactrurus* as outgroup taxa: *B. brachycaudus*, *B. mucronatus*, and *B. pseudomucronatus* (Fig. 4). Divergence between *B. mucronatus* and *B. pseudomucronatus* was dated at 12–27 mya, while divergence between *B. brachycaudus* and *B. mucronatus* + *B. pseudomucronatus* was dated at 30–58 mya (Corrigan et al. 2014), well before glacial episodes of the Pleistocene. These three lineages were likely well established before the Pleistocene, and, consequently, divergence between *B. mucronatus* and *B. pseudomucronatus* was not driven or associated with Pleistocene glaciation, as suggested by Koenenmann and Holsinger (2001).

We find further support for the subglacial refugia hypothesis by examining the present-day distribution of *B. mucronatus* overlaid onto the pre-Pleistocene drainage pattern of the ancient Teays River Valley (Fig. 5). The distributions of all of the species within *Bactrurus*, with the possible exception of *B. brachycaudus*, appear well correlated with pre-Pleistocene river drainage patterns rather than contemporary drainages (Fig. 5). The timing of speciation within *Bactrurus* (Corrigan et al. 2014) also suggests that these species or their ancestors had well-established lineages during the Pliocene, when the Teays River flowed across what is now the Midwestern United States.

Two populations in Saline and Gallatin counties in southern Illinois occur south of the glacial limit (Figs 1 and 2, arrows D and E; Fig. 5). The presence of these populations, as well as the fact that non-karst populations are directly associated with glacial deposits, has been taken as evidence against *B. mucronatus* persisting in subglacial refugia during the Pleistocene (Holsinger 1981, 1986; Koenemann and Holsinger 2001). It is possible, however, that these populations reflect more recent dispersal along the Wabash River into karst following glacial advances during the Pleistocene. This view is further supported by collections in Indiana along the lower Wabash River basin that were unavailable to Koenemann and Holsinger (2001). Molecular studies presently underway should help elucidate the biogeography history of this species.

Bactrurus brachycaudus appears able to occupy habitats similar to those where *B. mucronatus* is found, at least in central Illinois. However, nearly all populations of this species outside of central Illinois are associated with caves or karst springs (see Koenemann and Holsinger 2001). One possible explanation is that the central Illinois populations formerly resided in solutionally enlarged conduits within carbonate rocks that were formerly exposed at the surface, or at least at the water table, during the Pliocene. Devonian limestones are present very near the surface in southern Champaign Co., Illinois (SSW of our new northeastern range extension for *B. brachycaudus*) and just to

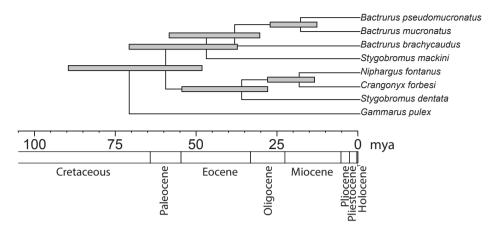


Figure 4. Groundwater amphipod relationships modified after the maximum clade credibility diagram of Corrigan et al. (2014) with 95% highest posterior density intervals shown as gray bars, and with additional details of geological timeline following Cohen et al. (2013).

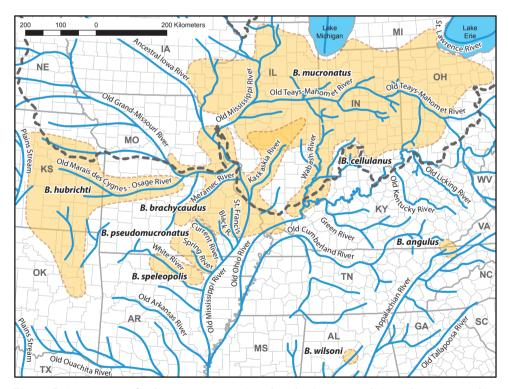


Figure 5. Species ranges for the genus *Bactrurus* (Amphipoda, Crangonyctidae) in relation to pre-Pleistocene rivers of the mid-western United States. Shaded areas with thin dashed lines represent species ranges. For *Bactrurus brachycaudus*, *Bactrurus hubrichti* and *Bactrurus mucronatus*, the range boundary has been interpreted in light of these rivers. Heavy dashed line is maximum extent of Pleistocene glaciation.

the south in Douglas Co., Illinois. Similarly, glacial deposits in Montgomery Co., Illinois, where one of the other two vexing localities of this species is located (Figs 1 and 2, arrow C), is underlain by carbonates of the Bond Formation (Willman et al. 1975, p. 196), which would have been exposed along river valleys during the Pliocene, when the Teays River was flowing westward through what is now central Illinois. It seems plausible, then, that this species, in addition to *B. mucronatus*, may have persisted throughout the Pleistocene in subglacial refugia.

The single Missouri population of *B. hubrichti* (Figs 1 and 2, arrow F) is interesting because it lies deep within the relatively continuous karst of the Missouri and Arkansas Ozark Plateaus developed in Ordovician dolomite. We confirmed the continued presence of this species from Miller Co., Missouri, where it had not been observed in nearly 75 years — since L. Hubricht collected seven specimens in August 1940 (Koenemann and Holsinger 2001). Remaining populations of *B. hubrichti* are associated with caves, springs, seeps, and wells in small disjunct carbonate outcrops, primarily in younger rocks of the Lower Permian Barnestone Formation of northeastern Oklahoma and eastern Kansas (Fig. 1). However, pre-Pleistocene river drainage patterns also may best explain the distribution of *B. hubrichti*, where the present-day distribution corresponds well with the old Marais des Cygnes and contemporary Osage rivers (Fig. 5). Other Ozark Bactrurus species have distribution patterns that match both current and Pliocene river drainage basins: B. speleopolis is found in the White River and Curia Creek watersheds in Arkansas, B. pseudomucronatus is found in the Spring, Eleven Point, and Current river watersheds (Fig. 5). These two species have non-overlapping ranges and also do not co-occur with the more widespread B. brachycaudus. Bactrurus brachycaudus presents a somewhat more confusing picture, but is associated with the Black River, St. Francis River, Meramec River and middle Mississippi River watersheds, perhaps extending up the Kaskaskia River watershed into central Illinois (Fig. 5).

Conservation assessments

Our conservation assessments indicate that five of the eight species of *Bactrurus* are at an elevated risk of extinction under IUCN Red List or NatureServe criteria (Table 1), with one species (*B. cellulanus*) already extinct. Three species (*B. angulus*, *B. speleopolis*, and *B. wilsoni*) are ranked as "Critically Imperiled" (G1) under NatureServe criteria primarily because of very restricted distributions and very few number of occurrences. IUCN Red List assessments of these three species also reveal that each species is threat-ened, however, *B. speleopolis* and *B. wilsoni* were ranked as "Vulnerable" under criterion D2 rather than at higher risk category. This is because although both species have very restricted distributions and are known from very few occurrences, there is no current evidence for continuing, observed, inferred, or projected decline in EOO, AOO, quality of habitat, or number of occurrences or subpopulations. Lack of evidence for declines in these factors also explains differences in threat categories between Nature-

Serve and IUCN Red List assessments for *B. pseudomucronatus* and *B. hubrichti*. Both species were assessed as "Vulnerable" (G3) under NatureServe criteria but were assessed at lower risk categories under IUCN Red List criteria. *Bactrurus brachycaudus* and *B. mucronatus* are two species at lowest risk of extinction according to both NatureServe and IUCN Red List assessments. Although populations of these species are not free from threats, both species are known from >100 occurrences, and there is no evidence that EOO or AOO has significantly declined.

Our NatureServe conservation ranks were generally very similar to previous assessments (Table 1; NatureServe 2015). *Bactrurus wilsoni* was previously assessed as "Imperiled-Critically Imperiled" (G1G2), but we downgraded the status rank to "Critically Imperiled" (G1) because inventory efforts of caves and springs in northern and central Alabama since 2002 have not resulted in the documentation of additional populations. *Bactrurus pseudomucronatus* was previously assessed as "Imperiled-Vulnerable" (G2G3). We upgraded the status rank to "Vulnerable" (G3) because of lower overall threat impacts, as most localities of this species occur on protected lands in rural areas that are predominantly forested. We downgraded the status rank of *B. hubrichti* from "Apparently Secure" (G4) to "Vulnerable" (G3). Although *B. hubrichti* has a large EOO, its distribution is likely fragmented, given the discontinuous extent of karst this species inhabits (Fig. 1). In addition, this species is still known from just 15 occurrences, as additional populations have not been reported in several years. Calculated status ranks were the same as previous assessments for all other species.

Threats

The most significant threat to all *Bactrurus* species is groundwater pollution, but the sources, scope, and potential severity of groundwater pollution varies among species and also among populations within a species. Impacts from groundwater pollution can be chronic, occurring over years to decades, or acute, on the order of hours or days. Common sources of groundwater pollution include septic system leachate, sewage, urban and storm water runoff, livestock waste, and pesticides and other chemicals used in agriculture and residential areas (lawns and landscaping). Termiticide treatment on the grounds around Jordan Hall on the campus of Indiana University in Bloomington, Indiana, in the 1960s resulted in the extirpation of all groundwater life at the type locality of *B. cellulanus* (Koenemann and Holsinger 2001; Lewis 2012, 2015). Populations associated with karst are particularly vulnerable to groundwater pollution, as karst aquifers often have low potential for auto-depuration and have a high probability of retention of contaminants (White 1988; Kačaroğlu 1999; Ford and Williams 2007).

Conversion of land for development, agriculture, and logging can lead to increased sedimentation and changes in local hydrology, which may degrade the quality of habitat or reduce the amount of habitat available. Additionally, groundwater extraction for various human needs can result in reduction or complete loss of amphipod habitat. An increasing threat to populations of *Bactrurus* in urban areas is the conversion of

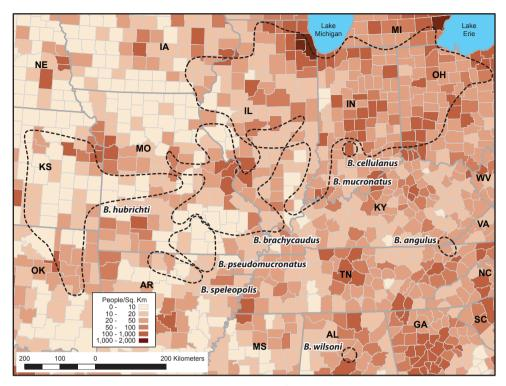


Figure 6. Human population density (2010 U.S. Census from the U.S. Census Bureau) by county with ranges for the eight *Bactrurus* species. For *Bactrurus brachycaudus*, *B. hubrichti*, and *B. mucronatus*, the range boundary has been interpreted as in Fig. 5.

land into impervious surfaces, such as roads, parking lots, and sidewalks. Impervious surfaces increase the speed and amount of storm water runoff leading to degradation of aquatic habitat through more rapid transport of contaminants and increased sediment load (Booth and Jackson 1997). Some populations of *B. brachycaudus* in the St. Louis, Missouri, metropolitan area and *B. mucronatus* in the Indianapolis, Indiana, metropolitan area occur where a significant (>30%) of land cover surrounding these populations has been converted to impervious surfaces, and these areas typically have high human population densities (Fig. 6).

Mining, natural gas, and oil drilling have impacted some populations of *Bactrurus*. At least one population of *B. brachycaudus* was extirpated due to complete removal of a cave system by limestone mining operations in Ste. Genevieve Co., Missouri. A population of *B. mucronatus* is known from a reclaimed limestone mine in La Salle Co., Illinois, but this population wasn't discovered until after mining operations ceased. Coal strip-mining potentially impacts populations of *B. mucronatus* in southwestern Indiana (Lewis 2015).

Over-collection for scientific purposes can reduce or possibly extirpate local populations. However, there is no evidence to suggest that any populations have been extirpated directly or indirectly due to scientific collection. Habitat disturbance caused by recreational cavers may pose a threat to some cave populations. *Bactrurus* are typically found underneath rocks or within interstices in gravel and cobble in pools and shallow streams in caves. Consequently, there is a risk of mortality caused by trampling with increased cave visitation, but data are lacking regarding whether increased recreational caving significantly impacts *Bactrurus* populations. Moreover, it is unclear whether most cave occurrences represent source or sink subpopulations. Source subpopulations of *Bactrurus* species primarily associated with karst may occur in epikarst, the zone below the soil layer but perched above caves where water percolates from the surface into caves through pores, joints, and fissures. Epikarst has been poorly sampled and studied, and underappreciated as important habitat for subterranean species until recently (Culver and Pipan 2014). At least 38 species of the crangonyctid genus *Stygobromus* are associated with epikarst in the United States (Culver et al. 2010; Culver and Pipan 2014).

Climate change is predicted to have significant impacts on the levels, quality, and sustainability of groundwater (Taylor et al. 2012; Treidel et al. 2012; Klove et al. 2014). Climate change is expected to impose changes in several important environmental variables that directly influence groundwater organisms and ecosystem processes (reviewed in Klove et al. 2014), including changes in water temperature, dissolved oxygen, recharge rates, altered hydrological regime, and groundwater levels, as well as groundwater quality (Earman and Dettinger 2011; Treidel et al. 2012). Many subterranean species may be particularly vulnerable to impacts of climate change, because of their unique habitat requirements, endemicity, adaptations, and often limited dispersal abilities. However, gaps in our understanding of distribution of groundwater organisms and groundwater ecosystem dynamics and services impair our ability to predict and manage species' responses to climate change.

Recommendations

Given results of our conservation assessments and available information on threats to populations, we offer several recommendations for study and management. First, studies are greatly needed to better ascertain the physical, chemical, and biological habitat variables that influence the survival of each species. These data are needed to better inform models of species distributions and responses to land use and climate change. Life history and demographic information are lacking for all *Bactrurus* species. Research is greatly needed to determine population sizes, generation time, reproductive cycles, life span, fecundity, sex ratios, and survivorship. Such data are needed to quantitatively predict the future status of populations and species (e.g., population viability analysis). In addition, little information exists on diet, diseases, parasites, and other basic life history traits. Such information would be useful in the management of individual species and groundwater ecosystems. Future efforts should focus on locating additional populations of *B. angulus*, *B. speleopolis*, and *B. wilsoni*. Inventory efforts may be aided by the development of species distribution models to predict where each species may potentially occur.

Groundwater recharge zones and flow patterns should be delineated for populations of species of greatest conservation concern (i.e., B. angulus, B. speleopolis, and B. wilsoni). Vulnerability mapping can then be conducted to estimate the risk and impacts of groundwater pollution to aid in land management decisions and protection of sensitive groundwater species. Studies are needed to determine the sources, nature, and extent of local threats to significant populations. Water quality should be regularly assessed at select sites to monitor for possible changes that might negatively impact populations. Recent molecular studies have discovered high levels of cryptic diversity within widely distributed stygobiotic morphospecies (Finston et al. 2007; Zaksek et al. 2009; Niemiller et al. 2012; Eme et al. 2013), which has important conservation and management implications (Niemiller et al. 2013a). Phylogeographic and species delimitation studies should be a priority to ascertain if any of the three widely distributed species (B. brachycaudus, B. hubrichti, and B. muconatus) are actually comprised of multiple morphologically cryptic, genetically distinct lineages. Finally, it is somewhat surprising that B. angulus (in Tennessee), B. speleopolis, and B. wilsoni are not included on state endangered and threatened species lists, as all three species were assessed as threatened under both NatureServe and IUCN Red List criteria. We recommend that the conservation status of these species be reevaluated in their respective states in light of our conservation assessments.

Conclusions

Subterranean amphipods in the genus Bactrurus are excellent candidates for addressing important questions in subterranean biogeography, as species in this genus occur in karst and non-karst habitats in both previously glaciated and non-glaciated regions in the central and eastern United States. Three species have extremely restricted distributions and are endemic to isolated karst areas. In contrast, three other species have exceptionally large distributions for subterranean fauna, which raises an important question of whether these species are presumably good dispersers or consist of assemblages of cryptic species with much smaller distributions. We suggest that the current distribution of *Bactrurus* has been more influenced by drainage patterns and other events dating before the Pleistocene than to post-glacial dispersal. Five of eight Bactrurus species were found to be at an elevated risk of extinction under IUCN Red List or NatureServe criteria, with one species already extinct (B. cellulanus). We identified 17 threats that either currently or may affect populations of Bactrurus in the near future. Groundwater pollution represents the most insidious threat to all Bactrurus species, although the sources, scope, and potential severity vary among species. Climate change may impact *Bactrurus* and other groundwater species in the coming decades, particularly endemic taxa with small distributions, such as *B. angulus* and *B. wilsoni*. However, knowledge gaps in our understanding of distributions of groundwater taxa and ecosystem dynamics impair our ability to model and effectively manage species' responses to climate change and other threats. Research is also needed to better understand the

life history, ecology, and demography of *Bactrurus*. Nonetheless, our conservation assessments strongly suggest that several species warrant consideration for state or federal listing as protected species and highlight the need for new conservation assessments (in the case of IUCN Red List) or reassessments (in the case of NatureServe) for ground-water and other subterranean species.

Acknowledgements

We are most grateful to David J. Soucek, (Illinois Natural History Survey, University of Illinois) for bringing our attention to the new northeastern population of *B. brachycaudus* which prompted us to complete this study. We thank Andrew C. Phillips (Illinois State Geological Survey, University of Illinois) for assistance with mapping Pleistocene glacial history. The Missouri collection from Klug's Cave was made under 2015 Wildlife Collectors Permit #16572. We thank Julian Lewis for providing additional records for *B. mucronatus* from Indiana, representing material collected with funding from The Nature Conservancy and the Indiana Natural Heritage Program.

References

- Adriaens T, San Martin y Gomez G, Bogaert J, Crevecoeur L, Beuckx J-P, Maes D (2015) Testing the applicability of regional IUCN Red List criteria on ladybirds (Coleoptera, Coccinellidae) in Flanders (north Belgium): opportunities for conservation. Insect Conservation and Diversity 8: 404–417. doi: 10.1111/icad.12124
- Akcakaya HR, Ferson S, Burgman MA, Keith DA, Mace GM, Todd CR (2000) Making consistent IUCN classifications under uncertainty. Conservation Biology 14: 1001–1013. doi: 10.1046/j.1523-1739.2000.99125.x
- Akcakaya HR, Ferson S, Root WR (2007) RAMA Red List. Version 3.0. Applied Biomathematics, Setauket. https://www.ramas.com/redlist.htm
- Anderson RC (1988) Reconstruction of preglacial drainage in its diversion by earliest glacial forebulge in the upper Mississippi Valley region. Geology 16: 254–257. doi: 10.1130/0091-7613(1988)016<0254:ROPDAI>2.3.CO;2
- Bachman S, Moat J, Hill AW, de Torre J, Scott B (2011) Supporting Red List threat assessments with GeoCAT: geospatial conservation assessment tool. ZooKeys 150: 117–126. doi: 10.3897/zookeys.150.2109
- Barnett DE (1970) Ecological investigation of cavernicole populations in Mansell Cave, Randolph County, Arkansas. Thesis, Northwestern State University of Louisiana, 52 pp.
- Barr TC (1968) Cave ecology and the evolution of troglobites. Evolutionary Biology 2: 35–102. doi: 10.1007/978-1-4684-8094-8_2
- Booth DB, Jackson CR (1997) Urbanization of aquatic systems: degradation thresholds, stormwater detection, and the limits of mitigation. Journal of the American Water Resources Association 33(5): 1077–1090. doi: 10.1111/j.1752-1688.1997.tb04126.x

- Cardoso P, Borges PAV, Triantis KA, Ferrandez MA, Martin JL (2011) Adapting the IUCN Red List criteria for invertebrates. Biological Conservation 144(10): 2432–2440. doi: 10.1016/j.biocon.2011.06.020
- Cardoso P, Borges PAV, Triantis KA, Ferrandez MA, Martin JL (2012) The underrepresentation and misinterpretation of invertebrates in the IUCN Red List. Biological Conservation 149(1): 147–148. doi: 10.1016/j.biocon.2011.06.020
- Cohen KM, Finney SC, Gibbard PL, Fan JX (2013) The ICS international chronostratigraphic chart. Episodes 36(3): 199–204.
- Corrigan LJ, Horton T, Fotherby H, White TA, Hoelzel AR (2014) Adaptive evolution of deep-sea amphipods from the superfamily Lysiassanoidea in the North Atlantic. Evolutionary Biology 41(1): 154–165. doi: 10.1007/s11692-013-9255-2
- Culver DC, Christman MC, Elliott WR, Hobbs III HH, Reddell JR (2003) The North American obligate cave fauna: regional patterns. Biodiversity and Conservation 12(3): 441–468. doi: 10.1023/A:1022425908017
- Culver DC, Holsinger JR, Christman MC, Pipan T (2010) Morphological differences among eyeless amphipods in the genus *Stygobromus* dwelling in different subterranean habitats. Journal of Crustacean Biology 30(1): 68–74. doi: 10.1651/09-3156.1
- Culver DC, Pipan T (2009) The biology of caves and other subterranean habitats. Oxford University Press, Oxford, 254 pp.
- Culver DC, Pipan T (2014) Shallow subterranean habitats: ecology, evolution, and conservation. Oxford University Press, Oxford, 258 pp. doi: 10.1093/acprof:oso/9780199646173.001.0001
- Cupples W, Van Arsdale R (2014) The preglacial "Pliocene" Mississippi River. Journal of Geology 12(1): 1–15. doi: 10.1086/674073
- Dutch S (2015) Pleistocene glaciers and geography. Department of Natural and Applied Sciences, University of Wisconsin – Green Bay. http://www.uwgb.edu/dutchs/earthsc-202notes/glacgeog.htm [accessed 25 June 2015]
- Earman S, Dettinger M (2011) Potential impacts of climate change on groundwater resources – a global review. Journal of Water and Climate Change 2(4): 213–229. doi: 10.2166/ wcc.2011.034
- Eme D, Malard F, Konecny-Dupre L, Lef Ebure T, Douady CJ (2013) Bayesian phylogeographic inferences reveal contrasting colonization dynamics among European groundwater isopods. Molecular Ecology 22(22): 5685–5699. doi: 10.1111/mec.12520
- Englisch U, Koenemann S (2001) Preliminary phylogenetic analysis of selected subterranean amphipod crustaceans, using small subunit rDNA gene sequences. Organisms Diversity & Evolution 1(2): 139–145. doi: 10.1078/1439-6092-00011
- ESRI (Environmental Systems Resource Institute) (2012) Environmental Systems Resource Institute ArcMap 10.1. Redlands, California.
- Espinasa L, McCahill A, Kavanagh A, Espinasa J, Scott AM, Cahill A (2015) A troglobitic amphipod in the ice caves of the Shawangunk Ridge: behavior and resistance to freezing. Subterranean Biology 15: 95–104. doi: 10.3897/subtbiol.15.4733
- Faber-Langendoen D, Master L, Nichols J, Snow K, Tomaino A, Bittman R, Hammerson G, Heidel B, Ramsay L, Young B (2009) NatureServe conservation status assessments: methodology for assigning ranks. NatureServe, Arlington, Virginia.

- Finston T, Johnson M, Humphreys W, Eberhard S, Halse S (2007) Cryptic speciation in two widespread subterranean amphipod genera reflects historical drainage patterns in an ancient landscape. Molecular Ecology 16(2): 355–365. doi: 10.1111/j.1365-294X.2006.03123.x
- Forbes SA (1876) List of Illinois Crustacea with descriptions of new species. Bulletin of the Museum of Natural History 1: 3–25. [plate I]
- Ford D, Williams P (2007) Karst hydrogeology and geomorphology. Wiley, New York, 562 pp. doi: 10.1002/9781118684986
- Fox R, Warren MS, Brereton TM, Roy DB, Robinson A (2011) A new Red List of British butterflies. Insect Conservation and Diversity 4(3): 159–172. doi: 10.1111/j.1752-4598.2010.00117.x
- Fullerton DS, Bush CA, Pennell JN (2003) Map of surficial deposits and materials in the eastern and central United States (east of 102°west longitude). Version 1.0. US Geological Survey Geologic Investigations Series I-2789. http://pubs.usgs.gov/imap/i-2789/
- Gaston KJ (1994) Rarity. Chapman and Hall, London, 205 pp.
- Gillespie GR, Scroggie MP, Roberts JD, Cogger HG, Mahony MJ, McDonald KR (2011) The influence of uncertainty on conservation assessments: Australian frogs as a case study. Biological Conservation 144(5): 1516–1525. doi: 10.1016/j.biocon.2010.10.031
- Hays RG (1980) State science in Illinois: the scientific surveys, 1850-1978. Board of Natural Resources and Conservation of the Illinois Institute of Natural Resources. Southern Illinois University Press, Carbondale, 257 pp.
- Holsinger JR (1978) Systematics of the subterranean amphipod genus Stygobromus (Crangonyctidae), part II: species of the eastern United States. Smithsonian Contributions to Zoology 266: 1–144. doi: 10.5479/si.00810282.266
- Holsinger JR (1980) Stygobromus canadensis, a new subterranean amphipod (Crangonyctidae) from Canada, with remarks on Wisconsin refugia. Canadian Journal of Zoology 58(2): 290–297. doi: 10.1139/z80-034
- Holsinger JR (1981) Stygobromus canadensis, a troglobitic amphipod crustacean from Castlegaurd Cave, with remarks on the concept of cave glacial refugia. Proceedings of the 8th International Congress of Speleology, Bowling Green, Kentucky 1: 93–95.
- Holsinger JR (1986) Zoogeographic patterns of North American subterranean amphipod crustaceans. In: Gore RH, Heck KL (Eds) Crustacean Biogeography. Custacean Issues. Balkema, Rotterdam, 85–106.
- Holsinger JR (2000) Ecological derivation, colonization, and speciation. In: Wilkens H, Culver D, Humphreys W (Eds) Subterranean ecosystems. Elsevier, Amsterdam, 399–415
- Holsinger JR, Mort JS, Recklies AD (1983) The subterranean crustacean fauna of Castleguard Cave, Columbia Icefields, Alberta, Canada, and its zoogeographic significance. Arctic and Alpine Research 15(4): 543–549. doi: 10.2307/1551240
- Holsinger JR, Sawicki TR, Graening GO (2006) *Bactrurus speleopolis*, a new species of subterranean amphipod crustacean (Crangonyctidae) from caves in northern Arkansas. Proceedings of the Biological Society of Washington 119(1): 15–24. doi: 10.2988/0006-324X(20 06)119[15:BSANSO]2.0.CO;2
- Homer CG, Dewitz JA, Yang L, Jin S, Danielson P, Xian G, Coulston J, Herold ND, Wickham JD, Megown K (2015) Completion of the 2011 National Land Cover Database for the conterminous United States – representing a decade of land cover change information.

Photogrammetric Engineering and Remote Sensing 81(5): 345–354. http://www.asprs. org/a/publications/pers/2015journals/PERS_May_2015/HTML/files/assets/common/ downloads/PE&RS%20May%202015.pdf

- Hubricht L (1943) Studies on the Nearctic freshwater Amphipoda, III. Notes on the freshwater Amphipoda of eastern United States, with description of ten new species. American Midland Naturalist 29(3): 683–712. doi: 10.2307/2421157
- Hubricht L, Mackin JG (1940) Descriptions of nine new species of fresh-water amphipod crustaceans with notes and new localities for other species. American Midland Naturalist 23(1): 187–218. doi: 10.2307/2485265
- IUCN (2001) IUCN Red List categories, version 3.1. Prepared by IUCN Species Survival Commission. IUCN, Gland, Switzerland, and Cambridge, UK. http://www.iucnredlist. org/static/categories_criteria [accessed 6 November 2015]
- IUCN (2010) Guidelines for using the IUCN Red List categories and criteria, version 8.1. Prepared by the Standards and Petitions Subcommittee, March 2010.
- IUCN (2015) The IUCN Red List of Threatened Species. Version 2015.2. http://www.iucn-redlist.org
- Kačaroğlu F (1999) Review of groundwater pollution and protection in karst areas. Water, Air, and Soil Pollution 113(1): 337–356. doi: 10.1023/A:1005014532330
- Klove B, Ala-Aho P, Bertrand G, Gurdak JJ, Kupfersberger H, Kvaerner J, Muotka T, Mykra H, Preda E, Rossi P, Uvo CB, Velasco E, Pulido-Velazquez M (2014) Climate change impacts on groundwater and dependent ecosystems. Journal of Hydrology 518(Part B): 250–256. doi: 10.1016/j.jhydrol.2013.06.037
- Koenemann S, Holsinger JR (2001) Systematics of the North American subterranean amphipod genus *Bactrurus* (Crangonyctidae). Beaufortia, Bulletin Zoological Museum University of Amsterdam 51(1): 1–56.
- Kornobis E, Pálsson S, Kristjánsson BK, Svavarsson J (2010) Molecular evidence of the survival of subterranean amphipods (Arthropoda) during Ice Age underneath glaciers in Iceland. Molecular Ecology 19(12): 2516–2530. doi: 10.1111/j.1365-294X.2010.04663.x
- Kornobis E, Pálsson S, Sidorov DA, Holsinger JR, Kristjánsson BK (2011) Molecular taxonomy and phylogenetic affinities of two groundwater amphipods, *Crangonyx islandicus* and *Crymostygius thingvallensis*, endemic to Iceland. Molecular Phylogenetics and Evolution 58(3): 527–539. doi: 10.1016/j.ympev.2010.12.010
- Kristjánsson BK, Svavarsson J (2004) Crymostygidae, a new family of subterranean freshwater gammaridean amphipods (Crustacea) recorded from subarctic Europe. Journal of Natural History 38(15): 1881–1894. doi: 10.1080/00222930310001597295
- Kristjánsson BK, Svavarsson J (2007) Subglacial refugia in Iceland enabled groundwater amphipods to survive glaciations. The American Naturalist 170(2): 292–296. doi: 10.1086/518951
- Lewis JJ (2012) Subterranean systems. In: Whitaker JO, Amlaner CJ (Eds) Habitats and ecological communities of Indiana presettlement to present. Indiana University Press, Bloomington, 156–175.
- Lewis JJ (2015) The subterranean asellids of Indiana (Isopoda), with the description of *Caecidotea dunlaporum*, new species. Journal of Cave and Karst Studies 77(2): 99–107. doi: 10.4311/2014LSC0111

- Lewis JJ, Bowman TE (1981) The subterranean asellids (*Caecidotea*) of Illinois (Crustacea: Isopoda: Asellidae). Smithsonian Contributions to Zoology 335: 1–66. doi: 10.5479/ si.00810282.335
- Mace GM, Collar NJ, Gaston KJ, Hilton-Taylor C, Akcakaya HR, Leader-Williams N, Milner-Gulland EJ, Stuart SN (2008) Quantification of extinction risk: IUCN's system for classifying threatened species. Conservation Biology 22(6): 1424–1442. doi: 10.1111/j.1523-1739.2008.01044.x
- Master L, Faber-Langendoen D, Bittman R, Hammerson GA, Heidel B, Nichols J, Ramsay L, Tomaino A (2009) NatureServe conservation status assessments: factors for assessing extinction risk. NatureServe, Arlington, Virginia.
- Mayden RL (1988) Vicariance Biogeography, Parsimony, and Evolution in North American Freshwater Fishes. Systematic Zoology 37(4): 329–355. doi: 10.2307/2992197
- McInerney CE, Maurice L, Robertson AL, Knight LRFD, Arnscheidt J, Venditti C, Dooley JSG, Mathers T, Matthijs S, Eriksson K, Proudlove GS, Hänfling B (2014) The ancient Britons: groundwater fauna survived extreme climate change over tens of millions of years across NW Europe. Molecular Ecology 23(5): 1153–1166. doi: 10.1111/mec.12664
- Mills HB (1958) From 1858 to 1958. Illinois Natural History Survey Bulletin 27: 83–103. http://hdl.handle.net/2142/9285
- NatureServe (2015) NatureServe Explorer: An online encyclopedia of life [web application]. Version 7.0. NatureServe, Arlington, Virginia. http://explorer.natureserve.org [accessed: 9 November 2015]
- Niemiller ML, Graening GO, Fenolio DB, Godwin JC, Cooley JR, Pearson WR, Near TJ, Fitzpatrick BM (2013a) Doomed before they are described? The need for conservation assessments of cryptic species complexes using an amblyopsid cavefish (Amblyopsidae: *Typh-lichthys*) as a case study. Biodiversity and Conservation 22(8): 1799–1820. doi: 10.1007/ s10531-013-0514-4
- Niemiller ML, McCandless JR, Reynolds RG, Caddle J, Tillquist CR, Near TJ, Pearson WD, Fitzpatrick BM (2013b) Effects of climatic and geological processes during the Pleistocene on the evolutionary history of the northern cavefish, *Amblyopsis spelaea* (Teleostei: Amblyopsidae). Evolution 67(4): 1011–1025. doi: 10.1111/evo.12017
- Niemiller ML, Near TJ, Fitzpatrick BM (2012) Delimiting species using multilocus data: diagnosing cryptic diversity in the southern cavefish *Typhlichthys subterraneus* (Teleostei: Amblyopsidae). Evolution 66(3): 846–866. doi: 10.1111/j.1558-5646.2011.01480.x
- Peck SB, Christiansen K (1990) Evolution and zoogeography of the invertebrate cave faunas of the Driftless Area of the Upper Mississippi River Valley of Iowa, Minnesota, Wisconsin, and Illinois, USA, USA. Canadian Journal of Zoology 68(1): 73–88. doi: 10.1139/z90-012
- Salafsky N, Salzer D, Stattersfield AJ, Hilton-Taylor C, Neugarten R, Butchart SHM, Collen B, Cox N, Master LL, O'Connor S, Wilkie D (2008) A standard lexicon for biodiversity conservation: unified classifications of threats and actions. Conservation Biology 22(4): 897–911. doi: 10.1111/j.1523-1739.2008.00937.x
- Reid JW, Huson PL, Bowen CA (2002) Northwestward range extension for *Diacy-clops harryi* (Crustacea: Copepoda). Northeastern Naturalist 9(2): 243–244. doi: 10.1656/1092-6194(2002)009[0243:NREFDH]2.0.CO;2

- Sharp RP (1988) Living ice: understanding glaciers and glaciation. Cambridge University Press, Cambridge, 225 pp.
- Smith DG (1985) The occurrence of the troglobiotic amphipod Stygobromus tenuis tenuis (Smith) (Crangonyctidae) in the Taconic Mountains of southwestern Massachusetts (USA): a case for the existence of a subterranean refugium in a glaciated region. International Journal of Speleology 14(1): 31–37. doi: 10.5038/1827-806X.14.1.4
- Sutton MR (2003) Geography and biology of caves on the Mark Twain National Forest Eleven Point Ranger District – Phase 2. Missouri Speleology 43(1): 6–52.
- Svavarsson J, Kristjánsson BK (2006) Crangonyx islandicus sp. nov., a subterranean freshwater amphipod (Crustacea, Amphipoda, Crangonyctidae) from springs in lava fields in Iceland. Zootaxa 1365: 1–17.
- Taylor RG, Scanlon B, Döll P, Rodell M, van Beek R, Wada Y, Longuevergne L, Leblanc M, Famiglietti JS, Edmunds M, Konikow L, Green TR, Chen J, Taniguchi M, Bierkens MFP, MacDonald A, Fan Y, Maxwell RM, Yechieli Y, Gurdak JJ, Allen D, Shamsudduha M, Hiscock K, Yeh PJF, Holman I, Treidel H (2012) Ground water and climate change. Nature Climate Change 3: 322–329. doi: 10.1038/nclimate1744
- Teller JT, Goldthwait RP (1991) The Old Kentucky River; A major tributary to the Teays River. Geological Society of America Special Papers 258: 29–42. doi: 10.1130/SPE258-p29
- Treidel H, Martin-Bordes JJ, Gurdak JJ (Eds) (2012) Climate change effects on groundwater resources: A global synthesis of findings and recommendations. International Association of Hydrologists – International Contributions to Hydrogeology, Taylor & Francis, 414 pp. Vandel A (1965) Biospeleology. Pergamon Press, Oxford, 524 pp.
- Weary DJ, Doctor DH (2014) Karst in the United States: A digital map compilation and database: U.S. Geological Survey Open-File Report 2014–1156, 23 pp. doi: 10.3133/ ofr20141156
- Webb DW, Wetzel MJ, Phillippe LR (1998) The aquatic biota and groundwater quality of springs in the Lincoln Hills, Wisconsin Driftless, and Northern Till Plains sections of Illinois. Illinois Natural History Survey, Center for Biodiversity, Technical Report 1998(6), 164 pp. http://hdl.handle.net/2142/9937
- White WB (1988) Geomorphology and hydrology of karst terrains. Oxford University Press, Oxford, 464 pp.
- Willman HB, Atherton E, Buschbach TC, Collinson C, Frye JC, Hopkins ME, Lineback JA, Simon JA (1975) Handbook of Illinois stratigraphy. Illinois State Geological Survey, Urbana, Illinois. Bulletin no. 95, 261 pp. http://hdl.handle.net/2142/35115
- Zakšek V, Sket B, Gottstein S, Franjević D, Trontelj P (2009) The limits of cryptic diversity in groundwater: phylogeography of the cave shrimp *Troglocaris anophthalmus* (Crustacea: Decapoda: Atyidae). Molecular Ecology 18(5): 931–946. doi: 10.1111/j.1365-294X.2008.04061.x